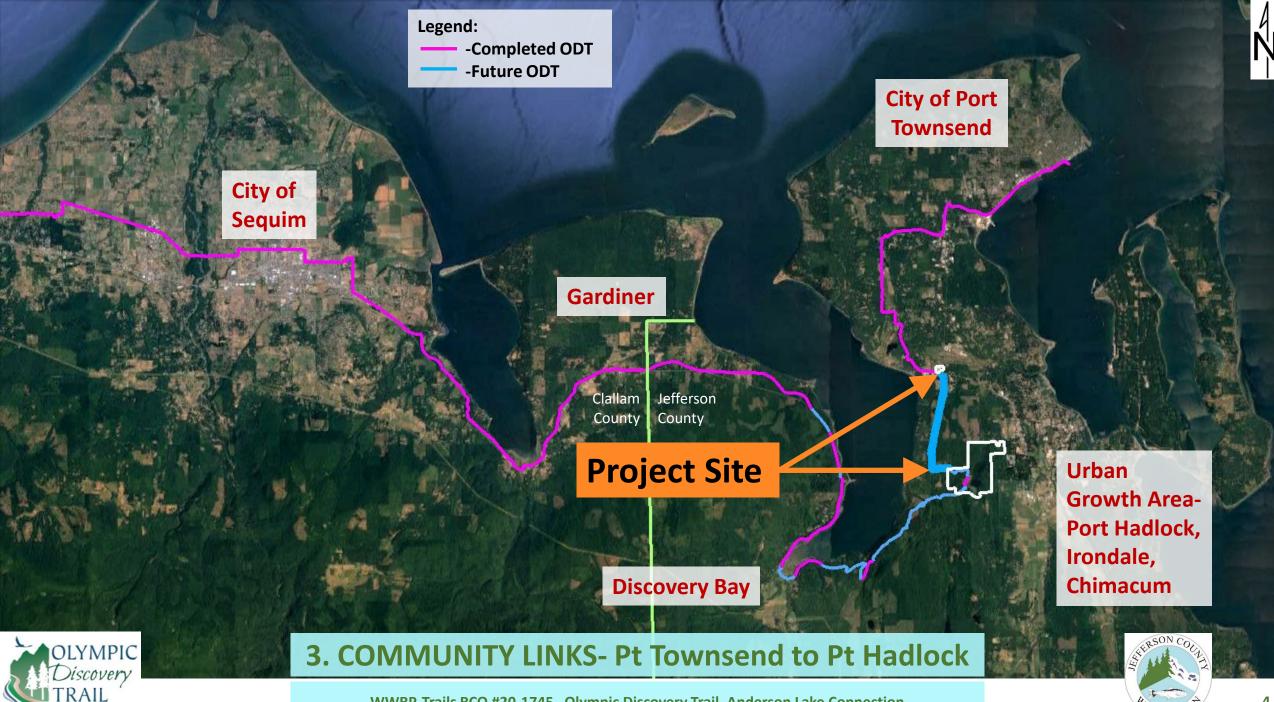




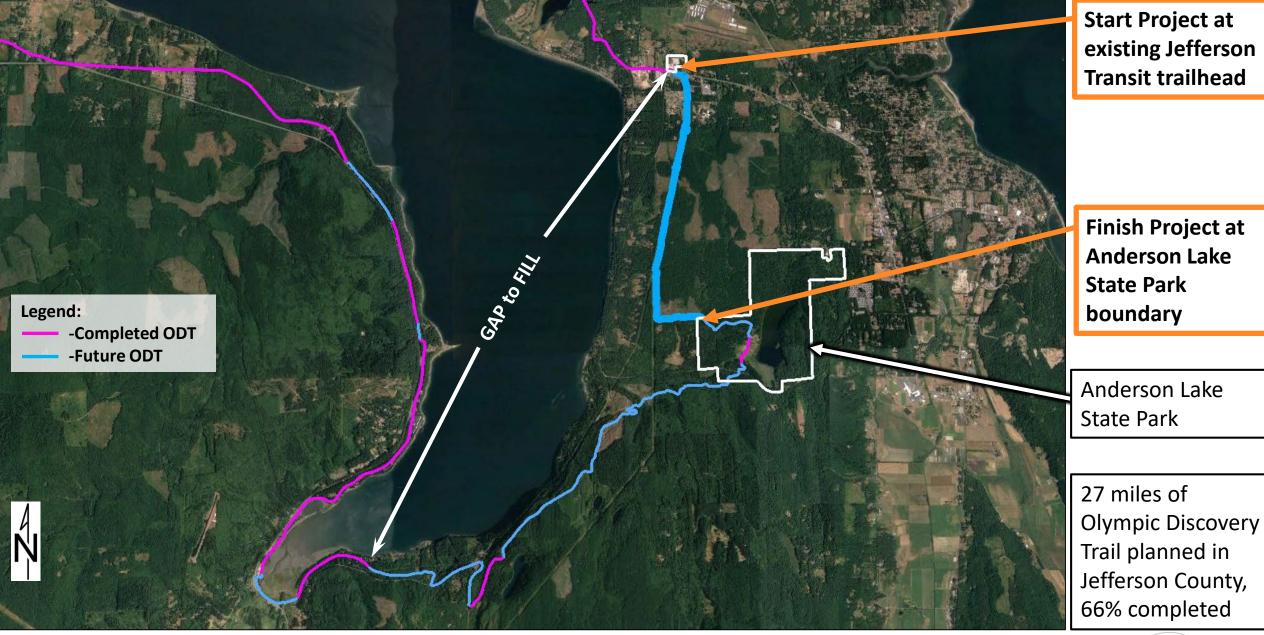
Project Scope





WWRP-Trails RCO #20-1745 Olympic Discovery Trail, Anderson Lake Connection

SHING





1. NEED: Inventory of existing ODT





1. NEED: SAFETY- No Separation!

WWRP-Trails RCO #20-1745 Olympic Discovery Trail, Anderson Lake Connection

State Route 20 conditions:

-Narrow shoulders

-High speed (50 mph)

-Deep ditches

-Tight guardrails

-High traffic count (6,100 ADT)

-High semi-truck 2-way traffic


-No safe 3 feet separation











- County Comp Plan
- County PROS
- County TIP
- PNNST
- GART

Jefferson County Parks, Recreation & Open Space Plan Update 2015 Jefferson County Parks and Recreation Department of Public Works 623 Sheridan Street Port Townsend, Washington 98368 360-385-9160

County

Motorized

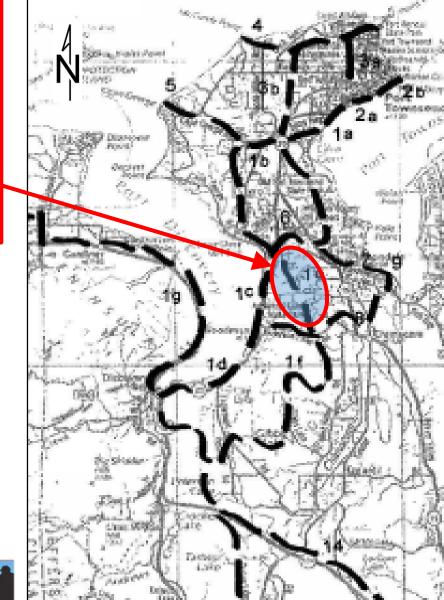
Plan-this

project

segment

Non-







1. NEED: 5 County, Regional & State Plans





Local Demographics:

- Income below state average
- Number of people with disability above state average

Current trail user counts:

- 496 per day
- 135,000 per year
- Plus Thousands more for special events



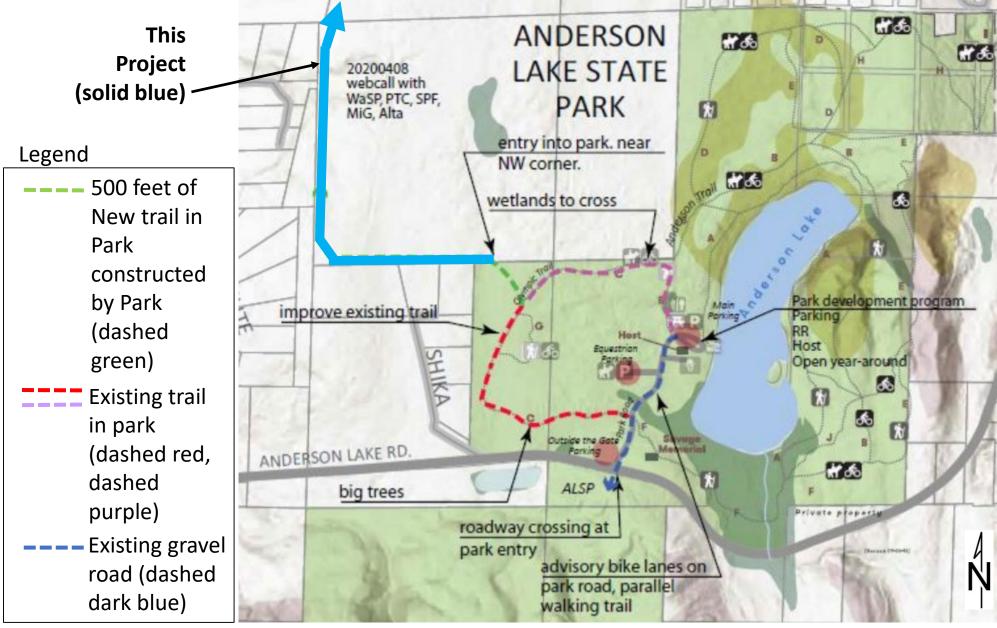




Typical trail in Anderson Lake State Park

OLYMPIC

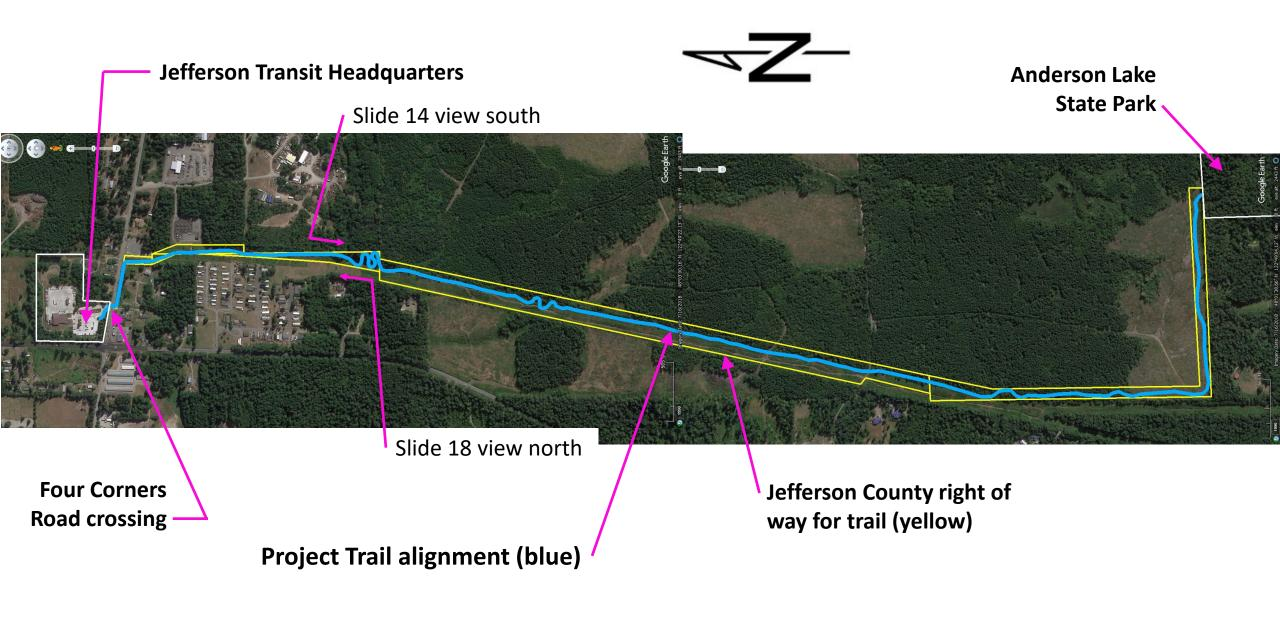
Discovery



2. LINK to TRAILS- South, Anderson Lake State Park







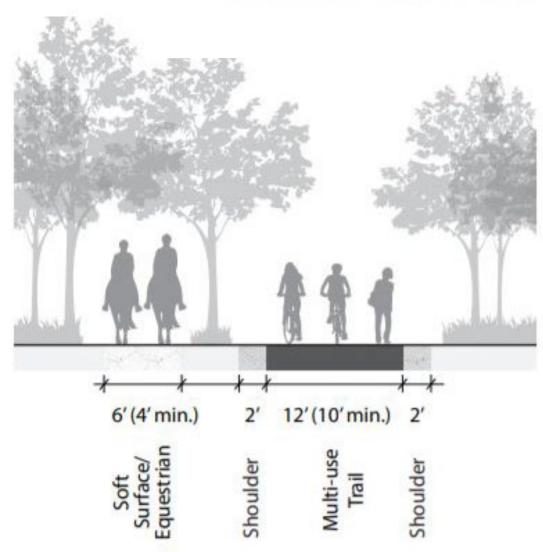



5. DESIGN- Wide R/W, ADA accessible

WWRP-Trails RCO #20-1745 Olympic Discovery Trail, Anderson Lake Connection



TYPICAL TRAIL SECTION







5. DESIGN- Paved, 10' wide, Separate horse trail





5. DESIGN- Signs, parking, shelter, tools, security

Jefferson Transit

WWRP-Trails RCO #20-1745 Olympic Discovery Trail, Anderson Lake Connection



13



(view to

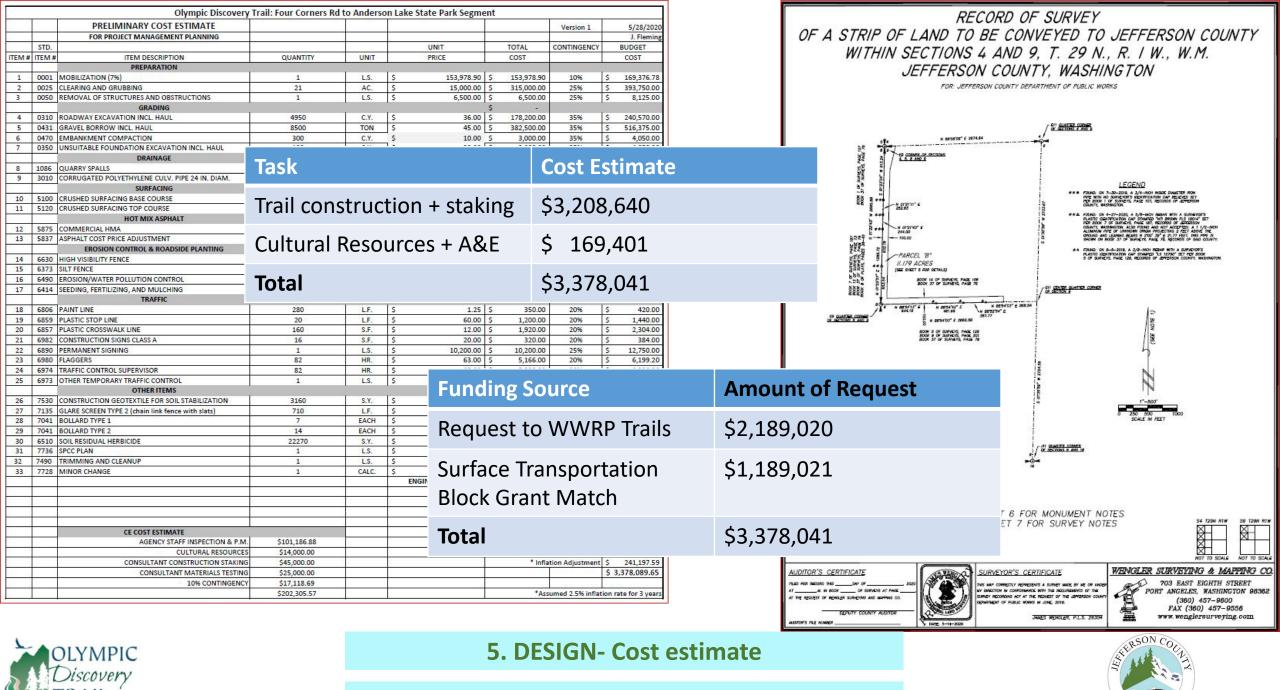
south)

Ń



WWRP-Trails RCO #20-1745 Olympic Discovery Trail, Anderson Lake Connection





- Avoids Shoreline
- Multi-use of utility corridor
- Stormwater LID / BMP
- Follow ground contours
- Resilient connect with transit
- Safe commute
- Outdoor recreation for all (ADA)
- Re-use waste on site
- Local sourced materials



6. SUSTAINABILITY- Efficient, healthy mode of travel

WWRP-Trails RCO #20-1745 Olympic Discovery Trail, Anderson Lake Connection



- 2 seasonal drainages
- 70 acre Anderson Lake
- Discovery Bay
- Salish Sea



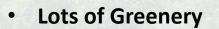
7. WATER ACCESS & VIEWS- Anderson Lake

M

1 Est







• Open Sky

ALC: NO

- Flowering shrubs, trees
- Distant mountains
- Discovery Bay waterview





WWRP-Trails RCO #20-1745 Olympic Discovery Trail, Anderson Lake Connection

ERSON C-

ASHINGTO

- Freer movement of wildlife.
- Seed disturbed areas with mixtures that enhance and attract foragers, browsers, & pollinators.



9. WILDLIFE HABITABAT ENHANCEMENT-







A crowd turned out Monday at the Jefferson County Commissioners meeting to hear public testimony about creating a new segment of the Olympic Discovery Trail from Four Corners Road to Anderson Lake State Park. Jeff Michaelson, at podium, said he was concerned that the trail was going to run along his property and he had issues with security. (Jeannie McMacken/Peninsula Daily News)

Jefferson County approves creation of new trail segment

Path to Anderson Lake would hasten connection to Olympic Discovery Trail

OPEN HOUSE OLYMPIC DISCOVERY TRAIL CONNECTION

LARRY SCOTT TRAIL TO SOUTH DISCOVERY BAY

Join us to discuss the development of an off-road bypass of State Route 20 for the Olympic Discovery Trail from Discovery Bay to the Larry Scott Trail in Port Townsend.

010017

Thursday, April 12th

6:00 - 8:00 pm

Location: Jefferson Transit at Four Corners 63 Four Corners Road.



Email your comments to: odt@co.jefferson.wa.us For more information: tinyurl.com/ODTExtension

We want to hear from you!

Port Townsend, WA 98368



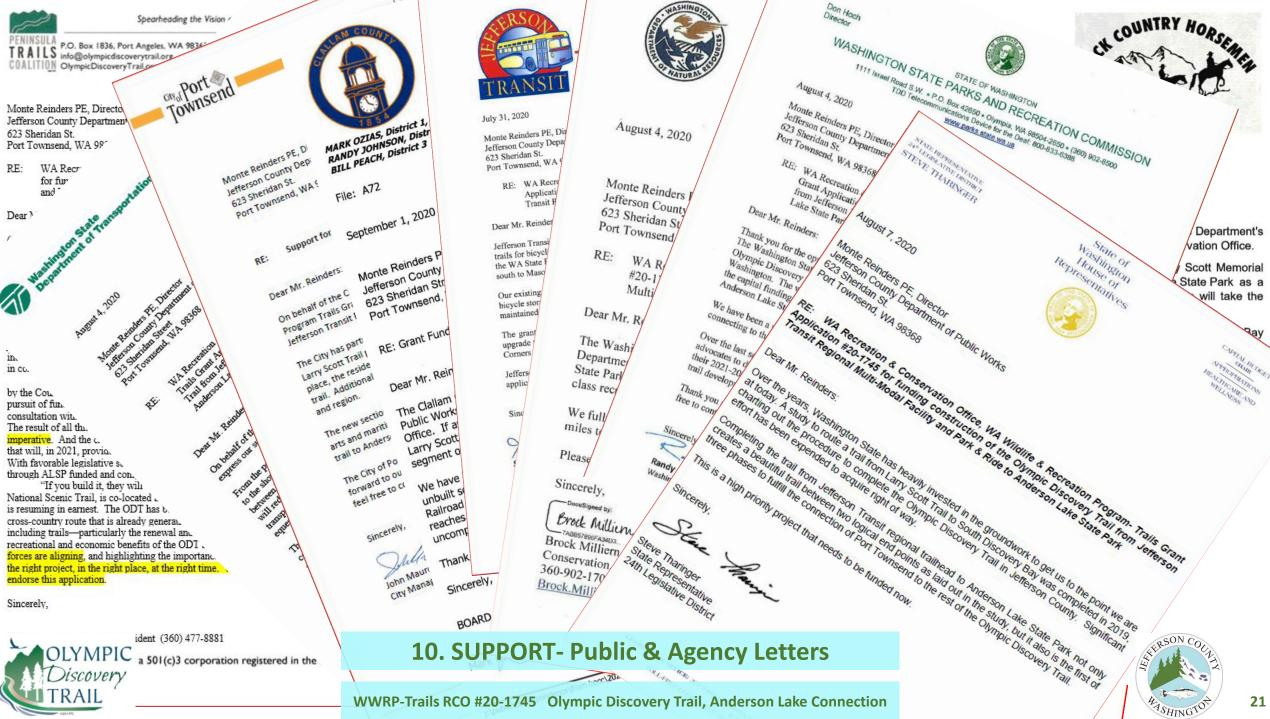


10. SUPPORT- Public Meetings, Media Coverage

WWRP-Trails RCO #20-1745 Olympic Discovery Trail, Anderson Lake Connection



20



Efficiencies:

- Federal Highway Administration's Surface Transportation Block Grant as match
- Public access at both ends.
- Timing with State Parks
- Existing access road along trail
- Land trade





11. COST EFFICIENCIES- Land trade, Timing, Match



